B B	ull. Inst. r. Sci. nat. Belg. ull. K. Belg. Inst. Nat. Wet.	Bruxelles Brussel	31-XII-1983	
55	SCIENCES DE LA TERRI	E - AARDWET	ENSCHAPPEN	1

NOTE CONCERNING THE ORIGIN OF SCHELDT ESTUARY BOTTOM SEDIMENTS (BELGIUM, THE NETHERLANDS)

BY

S. WARTEL, F. DE MEUTER (*) and A. RINGELÉ (**)

(With 1 figure and 2 photographs)

ABSTRACT

The analyses of gravels, shells and foraminifera of bottom sediments in the Scheldt estuary reveal a correlation between these sediments and the substratum. This is particularly so for the foraminifera assemblages. The results indicate on the one hand an erosion of Tertiary and Quaternary deposits and, on the other hand, a prevailing downstream sediment transport between the river Rupel and Antwerp and an up- as a downstream sediment transport as well in the river Western-Scheldt.

RESUME

L'analyse des graviers, mollusques et foraminifères des sédiments du fond de l'estuaire de l'Escaut montre une correlation entre les sédiments récents et le substratum. Ceci est particulièrement le cas pour les foraminifères. Les résultats indiquent d'une part une érosion des dépôts Tertiaires et Quaternaires. D'autre part le transport des sédiments est orienté vers l'aval entre le Rupel et Anvers et vers l'aval ainsi bien que vers l'amont dans l'Escaut Occidental.

(**) A. Nijsstraat 4, B-3045 Blanden.

^(*) Monitoraat Biologie, Naamsestraat 61, B-3000 Leuven.

INTRODUCTION

The Scheldt-estuary (Belgium, The Netherlands) sediments potentially derive from two sources: 1) The Scheldt river basin and 2) the North Sea. Former studies paid attention to the balance between both sources (DE GROOT, 1964, WOLLAST, 1972, PETERS and STERLING, 1976, WARTEL, 1977, SALOMONS *et al.*, 1981). In fact a third source must be considered, i.e. local erosion. Indeed the recent sediment layer in the river channel between the river Rupel and Antwerp is relatively thin and at many places even absent and thus Quaternary or Tertiary subbottom deposits can be eroded ((Wartel 1979, 1980). A clear distinction should also be made between three sediment populations i.e. gravels (≥ 2 mm), sands (2-0.063 mm) and « fines »: silt and clay (≤ 0.063 mm). They not only differ in transport mechanism but they can also differ in origin.

In this paper attention will be paid to the coarser populations (gravels,

shells) and to the foraminifera assemblages (sand).

Their relation to underlying Quaternary or Tertiary deposits will be discussed.

METHODS

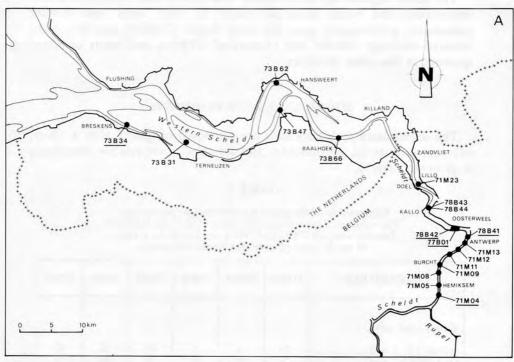
Eighteen samples, taken with a «Shipek» bottom-sampler in the river channel during several sampling programs (1971-1978), were analysed. The gravels (found in 6 samples) were examined microscopically and, where mentioned, chemically (CHEM), by X-ray diffraction (XRD) or scanning electron microscopy (SEM) combined with semi-quantitative energy dispersive X-ray analysis (EDAX). Where possible (in 4 « gravel »-samples) the observed molluscs and fish remnants were also identified. The foraminifera (17 samples) were separated from the sand fraction by the CCL4-flotation method.

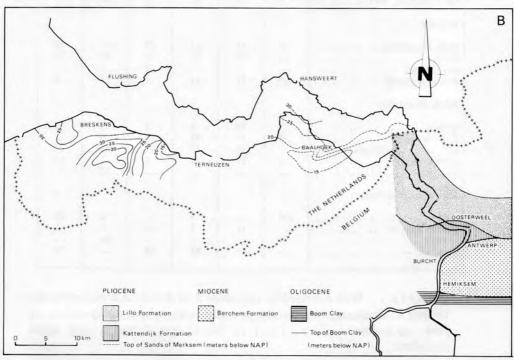
GRAVELS AND SHELLS

Gravel and shell deposits were observed essentially at four places in the Scheldt estuary (figure 1): near the river Rupel (71M04), near Oosterweel (78B42), near Baalhoek (73B66), near Breskens (73B34), and occasionally between Antwerp and Oosterweel (78B41 and 77B01). Former studies mentioned gravel deposits between Lillo and Zandvliet (LELOUP and KONIETZKO, 1956) and near Rilland (Antwerpse Zeediensten, unpublished data). These deposits have not been observed during this study.

Fig. 1. — The Scheldt estuary, location and sampling stations (gravel samples are underlined) (A) and geological outline map (B) (After VAN RUMMELEN, 1965 and LAGA, 1973).

N.B.: the belgian ordnance level is at — 2.40 m N. A. P.





The gravel deposits are composed of sedimentary rock fragments, shells, miscellanea and waste materials (table 1). The latter (not further considered) predominate near the river Rupel (71M04), are important between Antwerp (78B41) and Oosterweel (77B01), and occur in minor quantity at the other localities.

SEDIMENTARY ROCK FRAGMENTS

The sedimentary rock fragments are composed of quartz, flint or chert, silt- and sandstones, phosphorites and siderites. Their relative abundance is given in table 1.

Composition of the gravel fraction (weight percentages). The substantial percentage differences of the rock fragments between samples 77B01 and 78B42 are due to the presence of much larger phosphorites in the last sample.

TABLE 1

COMPOSITION	71M04	78B41	77B01	78B42	73B66	73B34
Gravel-sand ratio						
gravels (> 2 mm) sand (0.063-2 mm)	24 76	1 99	1 99	80 20	51 49	83 17
Gravels						
rock fragments	20 11 6 9	14 74 1 11	12 75 — 13	19 76 1 4	35 58 2 5	49 50 — 1
Rock fragments						
quartz	19 74 7 —	30 37 16 17	4 48 47 1	8 13 31 8	6 3 58 1 32	1 2 14 83 —
Silt- and sandstones						
quartz —	100	51 49	8 8 	51 49	6 8 86 —	26 1 - 73

a) Quartz: Well rounded to rounded; 2 to 4 mm and exceptionally 10 mm in diameter; transparent to translucent, white, milky-yellow or pink; inclusions (yellow, green or black) are common and often abundant.

- b) Flint or chert: (No attempt was made to distinguish) Subangular to angular with rounded edges; 2 to 4 mm, exceptionally 20 mm, in diameter; light-brown to almost black on fresh facture planes, otherwise covered with a white to grey (also green in sample 78B41) weathered crust.
- c) Silt- and sandstones: Loose rounded to subangular aggregates; 2 to 4 mm and, in samples 78B42 and 73B34 up to 10 mm, in diameter; composed of silt- to fine sand-sized detrital quartz grains. Some silt- and sandstones contain an appreciable amount of glauconite (glauconite silt- and sandstones in table 1). The jarosite silt- and sandstones are composed of irregular loose aggregates of fine sand-to silt-sized particles (mainly quartz and Ca-carbonate) with conspicuous white, yellow or orange specks outside but pitch-black inside. Minerals of the jarosite-group and gypsum are identified (XRD, VAN TASSEL, R., private communication, 1980) in the yellow and orange specks. Semi-quantitative EDAX-analyses indicate that all iron-bearing particles in the yellow or orange specks show weight percentages for K: 8-9 %, Fe: 52-57 %; S: 35-40 %, comparable to the calculated content in jarosite (K: 12 %, Fe: 50 %, S: 38 %).




Photo 1. — Jarosite aggregate (sample 73B66). Each white mark represents 1 μm. (SEM - photograph, K. Wouters).

The jarosite occurs as clay-sized, very platy, angular particles, either isolated or aggregated (photo 1). Well-crystallized gypsum, up to 60 µm in length, sparsely occurs on the surface of these gravels, but does not seem to be restricted to the yellow or orange specks nor to a given locality. At other localities also (Kallo) gypsum has been observed. Inside the jarosite silt- and sandstones numerous small irregular clay-sized spheres of pyrite (photo 2, insert) (determined by XRD and semi-quantitative EDAX analyses) occur. Silt-sized sulphur particles (showing only sulphur with EDAX) have also been observed (photo 2). Numerous silt- and sandstones (78B41, 77B01, 78B42 and 73B34), mainly light yellow to yellow brown coloured (limonite silt- and sandstones, table 1) occur. They constitute a very heterogeneous group and are further not considered.



Photo 2. — Quartz (q), sulphur (s) and pyrite (p) (sample 73B66). Each white mark represents 10 μ m. Insert shows magnified pyrite spherules (white mark is 1 μ m). (SEM - photograph, K. Wouters).

d) Phosphorites: Very well-rounded elongated gravels; ranging from 2 mm to 8 cm in length and up to 2 cm in diameter; brown to black; mainly composed of Ca-phosphate (CHEM, VAN TASSEL R., priv. comm. 1978).

e) Siderites: Very fine to medium sand-sized, rounded, platy, brown aggregates; mainly composed of siderite (XRD, VAN TASSEL R., priv. comm. 1980).

Before passing on to the discussion of the gravel analyses the reader should consider that, consequently to the relatively small sample sizes and the large differences in gravel-sand ratio (table 1), the given weight percentages will only approximate the composition of the gravel deposit.

Nevertheless, as will be seen, four different gravel populations can be discerned, each occurring at a given locality and related to subjacent

Quaternary or Tertiary deposits.

The gravel population of sample 71M04 consists of quartz and flint with some quartz sandstones. PAEPE and VAN HOORNE (1967) and BEECKMANS and VERBRUGGEN (1974) describe a Quaternary basal gravel layer, composed of quartz and flint, occurring on top of the Boom clay between the river Rupel and Burcht.

Furthermore subbottom (WARTEL, 1980) and seismic research (HEL-DENS, 1979) showed that, between the river Rupel and Antwerp, the Boom Clay reaches the Scheldt bottom and is eroded by it. Thus it seems obvious that the quartz and flint gravels of sample 71M04 are a lag deposit, derived from this Quaternary basal gravel layer.

In the Antwerp-Oosterweel area (77B01, 78B41, 78B42) quartz and flint

occur but also glauconite silt- and sandstones and phosphorites.

The glauconite silt- and sandstones are without any doubt eroded from glauconite-rich Miocene (Berchem Formation) (*) deposits (up to 60 % glauconite in the total sediment (BASTIN, 1966)). In this context it is worth noting that also in samples 71M13, 78B41, 77B01 and 78B42 an appreciable amount of glauconite is found (13 to 20 % in the 125-250 μm fraction) in comparison with samples from the upstream (7 to 11 % in the 125-250 µm fraction) and downstream (1 to 12 % in the 125-250 µm fraction) parts of the estuary. The phosphorites are probably derived from Pliocene (Kattendijk Formation) gravel layers (XRD, VAN TASSEL R., priv. comm., 1979; LAGA, 1972). The occurrence of Miocene and Pliocene deposits in this area has been shown by subbottom profiling (WARTEL, 1980). Quartz and flint are probably derived from the Quaternary basal gravel layer, eroded by the river Scheldt in the Oosterweel area as well as upstream of it (WARTEL 1978, 1980).

In the neighbourhood of Baalhoek (73B66) siderites and jarosite siltand sandstones occur. Siderites occur in some tubular concretions (Tasselia Ordam, de HEINZELIN, 1964) which from important layers in the Sands of Merksem (Lillo Formation) (VAN TASSEL, 1964) and were also observed on the tidal flats near Lillo (LELOUP and KONIETZKO, 1956) indicating erosion of them in this area. However, in the Baalhoek area the top of the Sands of Merksem occurs at -22.5 to -27.5 m below

^(*) The lithostratigraphical units mentioned are these described in DE MEUTER and LAGA, 1977.

the Belgian ordnance level (VAN RUMMELEN, 1965) (Fig. 1B) and thus erosion of it can only be considered in the deeper parts of the channel (up to -30 m). The origin of the jarositic-minerals is problematical. Jarositic-minerals have been observed by VAN TASSEL (1956) in several outcrops of the Kempen Clay (Quaternary) as a weathering product of pyrite. Also the gypsum crystals found in the jarosite gravels can be seen as a weathering product of pyrite in the presence of Ca-carbonate. It is not clear however whether this weathering has taken place in the river Western-Scheldt or elsewhere. Between Baalhoek and Breskens no gravel deposits have been found in the river channel (*) but in the Breskens area a gravel deposit, on top of a clay bed, occurs in a tidal gully near the left bank (73B34). According to the geological map of the Netherlands (VAN RUMMELEN, 1965) this clay bed can be identified as the Boom Clay (Fig. 1B). The gravels contain an appreciable amount of phosphorites. However, compared with samples 78B41, 77B01 and 78B42, glauconite silt- and sandstones are almost absent, which agrees with the absence of lower Miocene deposits in the substratum. According to VAN RUM-MELEN (1965) the Boom Clay is here overlain with a relatively thin layer of Upper Miocene (Berchem Formation) deposits on top of which are Pliocene (Kattendijk Formation) deposits.

Summarizing the results of the gravel analyses a local origin for most gravels can be postulated. No evidence for a considerable horizontal transport has been found.

SHELLS AND MISCELLANEA

The shell fraction consists mainly of molluscs (most broken and only in four samples identifiable). The ratio of shells to rock fragments is roughly 1: 2 near the river Rupel (71M04), 5:1 in the Antwerp-Oosterweel area (78B41, 77B01, 78B42) and 1: 1 in the Western-Sheldt (73B66, 73B34).

A list of identifiable molluscs is given in table 2. Table 3 summarizes their probable origin. As will be seen these data supplement the assumptions made from the gravel analysis. Also a new assumption regarding sample 71M04, taken near the river Rupel, can be made. At least half, and probably most, of the molluscs in this sample differ in origin from the accompanying gravels.

Furthermore indications as « fresh water », « stagnant or slowly running water » are irrelevant to the river Scheldt in this area. These molluscs thus probably derive from the upstream (or lateral) part of the Scheldt river basin. The molluscs found in the Oosterweel area belong to the Kattendijk and Lillo Formations. No distinction can be made with the

^(*) In the river Western-Scheldt only soft, flat clay-balls (up to 20 mm in diameter and 5 mm in thickness) occur at the bottom of the channel between Terneuzen and Hansweert (FAAS and WARTEL, 1973).

 $\label{eq:TABLE 2}$ Identifiable molluscs with their probable origin.

Sample	Species	Origin
71M04	Planorbis leucostoma (MILL.) Valvata piscinalis (MÜLL.)	Fresh stagnant water - recent Fresh stagnant or slowly running water - recent
	Dreissema polymorpha (PALL).	Fresh stagnant water and rivers -
	Pisidium amnicum (MÜLL.)	Fresh stagnant water and rivers
	Sphaerium solidum (NORM.) Sphaerium vivicola (LAM.) Physa acuta (DRAP.)	Fresh water, rivers - recent Fresh water, rivers - recent Fresh or brackish, stagnant water recent
	Lymnaea peregra (MÜLL.)	Fresh or brackish water, stagnan or running, also out of water recent
	Lymnaea palustris (MÜLL.)	Fresh or bracking water, also ou of water - recent
	Bithynia tentaculata (L.)	Fresh or brackish, stagnant of slowly running water - recent
	Theodoxus fluviatilis (L.)	Fresh or brackish, running water
	Remnants of Unio sp.	
78B42	Astarte basteroti (JONK.) Astarte obliquata obliquata (SOW.) Lucinoma borealis (L.) Cyclocardia chamaeformis (SOW.) Lyropecten opercularis (L.) Angulus benedeni (N. et W.) Corbula gibba gibba (OLIVI) Turritella sp. Astarte omalii (JONK.) Astarte obliquata burtinea (JONK.)	Lillo formation (Upper Pliocene) Kattendijk formation (Lower Pliocene) Kattendijk formation (Lower Pliocene)
73B66	Littorina littorea (L.) Hydrobio sp. Cerastoderma edule (L.) Hinia reticulata (L.) Neptunia contraria (L.) Turritella sp. Corbula gibba gibba (OLIVI) Laevicardium decorticatum (W.) Astarte basteroti (JONK.) Ostrea edulis edulis (L.) Pygocardium rustica (SOW.) Cyclocardium chamaeformis (SOW.) Artica islandica (L.) Mytilus edulis (L.) Dosinia exoleta (L.)	Brackish and salt water - recent Lillo formation (Upper Pliocene)
73B34	Ostrea edulis edulis (L.) Mytilus edulis (L.) Cerastoderma edule (L.)	Brackish and salt water - recent Brackish and salt water - recent Brackish and salt water - recent

TABLE 3 Summary of the origin of identifiable molluscs listed in table 2. (+++=100~%, ++=>50~%, +=<50~%, -=absent).

		Tertiary	Quaternary		
Sample	Miocene	Pliocene			
	Berchem formation	Kattendijk formation	Lillo formation	Fluviatile	Marine
71M04	+	+	=	++	-
78B42	-	+	++	-	-
73B66	-	-	++	-	+
73B34		_	=	=	+++

Quaternary basal gravel layer, which holds the same species. Here a similar origin as the gravels can be postulated. The same reasoning holds for sample 73B66 (Baalhoek). Most of the molluscs in this sample belong to the Lillo Formation. Near Breskens (73B34) no Tertiary molluscs were observed (all species are recent and marine) notwithstanding the phosphorites (Kattendijk Formation?) occuring in this sample.

The miscellanea (table 1) comprise fish teeth, coprolite-like and tubular concretions. In two samples fish remnants were found. For sample 78B42: a crown of a tooth with part of the root (Carcharinus sp., Mio-Pliocene), two parts of a theeth (Myliobatis sp., Quaternary basal gravel), part of a dorsal vertebra (Teleostei, unknown origin) and for sample 73B66: part of a tooth (Isorodei, Lillo Formation) (all determinations by Herman J., 1980). The origin of these fish remnants corroborates the previous results. The coprolite-like concretions (73B66), approximately 10 mm long and 1 to 2 mm in diameter, are pointed at both ends and composed of siltand clay-sized particles. They are of unknown origin. The tubular concretions are 1) in sample 78B41: 7 mm long, 0,5 mm in diameter, grey coloured, composed of pyrite (XRD, VAN TASSEL R., priv. comm., 1980), similar pyrite concretions are known from the Boom Clay (VAN-DENBERGHE, 1978) and 2) in sample 73B66: 1 to 2 mm in diameter, vellowish-brown to brown, composed of silt-sized particles in a brown coloured matrix of siderite (XRD, VAN TASSEL R., priv. comm., 1980), probably eroded from the Sands of Merksem (Lillo Formation). Summarizing it can be said that, supplementary to the results of the gravel analyses, also the molluscs (except for sample 71M04), fish remnants and tubular concretions have a local origin.

FORAMINIFERA

At least an important part of the gravel fraction (rock fragments, shells) constitutes apparently a lag deposit, inherited from eroded Tertiary or Quaternary deposits. In order to ascertain to what extent this observation is also valuable for the accompanying sand fraction, the foraminifera from the gravel samples and, for comparative purposes, also from 12 sand samples, taken at intermediate positions between the gravel samples (Fig. 1A), were analysed. Reference could be made to detailed studies of the benthonic foraminifera from the Miocene, Pliocene and Pleistocene deposits of northern Belgium (LAGA, 1972 and DE MEUTER, 1974). Comparison was made easy inasmuch as the foraminifera of most samples did not show traces of alteration.

Apparently they were not subjected to a long distance transport.

From table 4 and the geological outline-map (Fig. 1B) following deductions can be made:

- 1) Souh of Hemiksem (71M04) only Paleogene nummulites occur, clearly indicating a downstream transport.
- 2) Between Hemiksen and Antwerp (71M05 to 78B41) Kattendijk Formation and, to a less degree, Berchem Formation foraminifera occur in the bottom sediments. It can be seen from the geological outline-map (Fig. 1B) that both formations occur in the substratum and thus the hypothesis of a local origin of these bottom sediments is very acceptable.
- 3) Between Oosterweel and Hansweert (78B42 to 73B47) foraminifera from the Lillo Formation predominate in accordance with the substratum. Foraminifera from the Kattendijk formation decrease in number between Oosterweel and Kallo (78B43, 78B44) indicating a prevailing downstream transport.
- 4) Between Hansweert and Terneuzen (73B62 to 73B31) foraminifera from the Lillo Formation decrease and these from the Kattendijk Formation increase. This is understandable when considering the geological substratum since the top of the Kattendijk Formation occurs westward of Terneuzen at depths erodible by the river, but dipping eastward, it lies too deep near Hansweert to be erodible (VAN RUMMELEN, 1965). The upstream decreasing amount of Kattendijk Formation foraminifera is an indication for upstream sediment transport. However the downstream amount of foraminifera from the Lillo Formation indicates also a downstream sediment transport. The overall image is that of mixing by tidal activity.
- 5) Near Breskens (73B34) only recent foraminifera occur, and no correlation with the substratum can be made.

TABLE 4
Summary of the origin of foraminifera assemblages.

(+++=100%, ++=>50%, +=<50%, -= absent).

	Paleogene				
Sample		Miocene	Pliocene		Quaternary
		Berchem formation	Kattendijk formation	Lillo formation	
71M04	+++	_	_	_	
71M05	-	+	++	_	-
71M08	Щ.	2	+++	1 2	_
71M09	-	+	++	_	-
71M11	_	_	+++	-	mai -
71M12	-	++	+	-	r -
71M13	_	++	+	_	_
78B41	-	+	++	-	-
78B42	-	_	++	+	-
78B43	_	-	+	++	-
78B44	-	-	+	++	-
71M23	_	1 <u>110</u> 9	_	+++	
73B66		-	-	+++	+
73B62	-	-	+	++	+
73B47	-10	<u> </u>	+	++	+
73B31	-	-	++	+	+
73B34	-	<u></u>	_	_	+++

DISCUSSION

The foregoing analyses reveal new evidences on the origin of the gravel and sand fractions of recent Scheldt estuary bottom sediments. They also corroborate previously observed erosion of Quaternary and Tertiary formations in the river channel (WARTEL, 1980). It appears from these

analyses that the gravels and most shells are lag deposits, showing no evidence for a horizontal sediment transport. The foraminifera assemblages also refer to a local origin. Hence it can be assumed that at least an important part of the recent sand population consists of reworked subbottom deposits. Horizontal transport of the sand fraction, as far as it can be deduced from the foraminifera analyses, is limited and has a prevailing downstream component between the river Rupel and Kallo and a down- as upstream component as well in the river Western-Scheldt. The question whether recent North Sea sands are transported landinward can not be answered on the hand of the analyses discussed in this paper. However if such a supply exists than the analyses suggest that if will be significant only in the lower part of the river Western-Scheldt (e.g. up to Hansweert) and will decrease towards Zandvliet.

SALOMONS et al. (1981), in a study of heavy metals in the Scheldt estuary, observed in the suspended sediments of the Antwerp-Zandvliet area higher concentrations for Fe and P than one would deduce from a theoretical mixing curve for marine and fluvial sediments. In the same area however phosphorites and siderite gravels occur on the channel bottom and a possible correlation with the high Fe and P concentrations must be considered.

Finally it should be noted that the assumption of estuarine erosion and reworking of older sediments as a source for recent bottom sediments is not limited to the Scheldt estuary. COLQUHOUN et al. (1974) arrived at a similar conclusion for the coastal plain estuaries of the Atlantic coast of North America.

ACKNOWLEDGEMENTS

The authors wish to thank Dr. K. WOUTERS (Inst. r. Sci. nat. Belgique) for the SEM and EDAX analyses, Dr. R. VAN TASSEL (Inst. r. Sci. nat. Belgique) for CHEM and XRD analysis and Dr. J. HERMAN (Geol. Survey, Belgium) for determining the fish remnants. Thanks are also extended to the Director of the Delta Institute for Hydrobiological Research (The Netherlands) and the Director of the Antwerpse Zeediensten (Ministry of Public Works, Belgium) for ship facilities.

Manuscript received 16 August 1982.

REFERENCES

BASTIN, A.

Sedimentpetrologie van de Zanden van Edegem en de Zanden van Antwerpen.
 — Het Ingenieursblad, 35 (17), 547-550.

BEECKMANS, B. & VERBRUGGEN, C.

1974. Bijdrage tot de kennis der Kwartaire afzettingen op de topzone van de Boomse Cuesta. — Aard. Dienst België, Prof. Pap., 1974, 4, 28 pp.

COLQUHOUN, D. J., COMER, C. D. & PIERCE, J. W.

1974. Nature of estuarine deposits Atlantic Coast of North America. — Mém. Inst. Géol. Bassin Aquitaine, 1974-7, 247-252.

DE GROOT, A. I.

1964. Origin and tranport of mud in coastal waters from the Western Scheldt to the Danish frontier. — Deltaic and shallow marine deposits. Developments in sedimentology, 1, 93-100.

DE HEINZELIN, J.

1964. Pogonophores fossiles? - Bull. Soc. belg. Géol., XXIII, 501-510.

DE MEUTER, F.

1974. Bijdrage tot de systematiek en de paleoecologie van de benthonische foraminiferen uit het Mioceen van België. — Doktoraatsproefschrift, Kath. Univ. Leuven, 3 vol., 350 pp.

DE MEUTER, F. & LAGA, P.

 Lithostratigraphy and biostratigraphy based on benthonic foraminifera of the Neogene deposits of northern Belgium. — Bull. Soc. belge Géol., 85, 133-152.

FAAS, R. W. & WARTEL, S.

1973. Study of bottom sediments and channel slopes in the Schelde estuary. — Koninklijk Belgisch Instituut voor Natuurwetenschappen, Preliminary report, 32 pp.

HELDENS, PH.

1979. Een reflektieseismische studie van de Boomse Klei tussen Temse en Antwerpen.

— Proefschrift, Rijksuniversiteit Gent, 38 pp.

LAGA, P.

1972. Stratigrafie van de Mariene Plio-Pleistocene afzettingen uit de omgeving van Antwerpen met een bijzondere studie van de foraminiferen. — Doktoraatsproefschrift, Kath. Univ. Leuven, deel I en II, 252 pp.

.973. The neogene deposits of Belgium. Guide book for the field meeting of the Geologists Association of London, 31 March-3 April 1973. — Aard. Dienst

van België, 49 pp.

LELOUP, E. & KONIETZKO, B.

1956. Recherches biologiques sur les eaux saumâtres du Bas-Escaut. — Mém. Inst. r. Sci. nat. Belg., 132, 100 pp.

PAEPE, R. & VAN HOORNE, R.

1967. The stratigraphy and paleobotany of the late Pleistocene in Belgium. — Toelicht, Verhand, Geologische Kaart en Mijnkaart van België, 8, 96 pp., 14 pl.

PETERS, J. J. & STERLING, A.

1976. Hydrodynamique et transport de sédiments de l'estuaire de l'Escaut. — Programme national de recherche et de développement, Belgique, Projet Mer, rapport final, 10, 1-70.

SALOMONS, W. & EYSINK, W. D.

1981. Pathways of mud and particulate metals from rivers to the Southern North Sea. — Delft hydraulics Laboratory, Publ. 253, 1-34.

VANDENBERGHE, N.

1978. Sedimentology of the Boom Clay (Rupelian) in Belgium. — Verh. Kon. Acad. Wetensch., België, 40, no 147, 137 pp.

VAN RUMMELEN, F. F. F. E.

1965. Toelichting bij de geologische kaart van Nederland, 1: 50.000, bladen Zeeuwsch-Vlaanderen West en Oost. — Geol. Stichting Nederland, afd. Geol. Dienst, 79 pp.

VAN TASSEL, R.

1956. Occurrences de minéraux jarositiques en Belgique. — Bull. Inst. r. Sci nat. Belg., 32, nº 24, 12 pp.

1964. Concrétions tubulées du Merksémien (Pleistocène inférieur) à Anvers. — Bull. Soc. Belg. Géol., LXXIII, 3, 469-500.

WARTEL, S.

- 1977. Composition, transport and origin of sediments in the Schelde estuary. -
- - Texel, the Netherlands, September 17-23, 1979, Abstracts, 2 pp.
- The Tertiary and Quaternary subbottom of the Schelde estuary near Antwerpen (Belgium). Geol. en Mijnb., 59, 233-240.

WOLLAST, R.

1972. L'estuaire de l'Escaut. Circulation, accumulation et bilan de masse. — Programme national de recherche et de développement, Belgique, Projet Mer, rapp. synt., journ. étud., 6-8 nov. 1972, 231-264.

- 1977. Commention, registers, and variety of softweets in the married entires.
- 1975. Onderriek van der arbeiteten van bestehtlig estuareas in de densevier van
- O'R. A linguage and Commentary organistic beliefable comments of the second organism or the second organism of the second organism or the second organism organism or the second organism organi
- 1980. The Territory and Quarternary such and the contrary near

7 2 1 1 1 7 7 7 7

[972] L'engalue de Phasach, Liculation, se considerant et blis. Le carret. — 150 general nomes de archérété et sie archéré